

# **Moss Point**

### The HOK Planning Group


Steve Schukraft Todd Meyer Dhaval Barbhaya

**Judson and Partners** 

Clyde Judson



### **Moss Point**





### Moss Point | Agenda

## **Presentation**

- 1. Context
- 2. Emerging Vision
- 3. Plans & Studies
- 4. Discussion



### Moss Point | Context

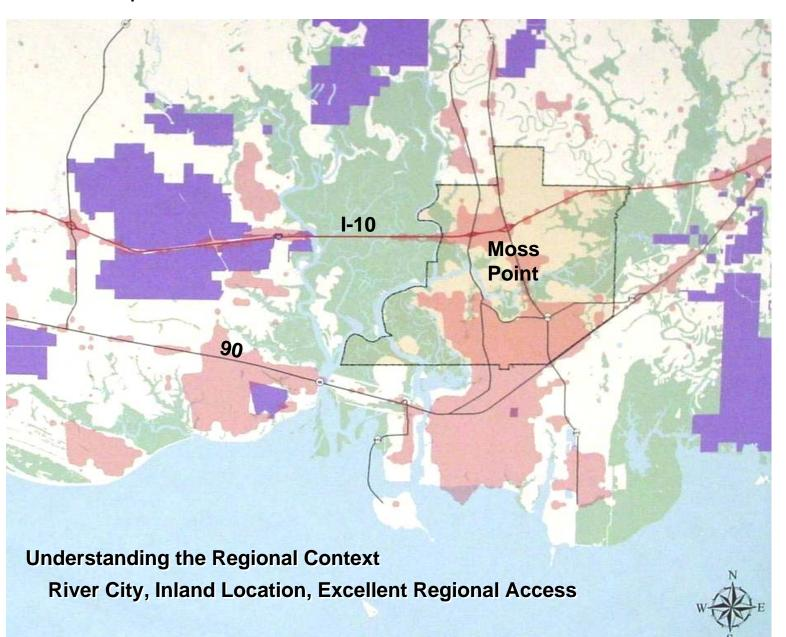
### **Listening to Local Leaders**





# GOVERNOR'S COMMISSION RECOVERY, RESULTABLES, ASSETUTORS, ASSETUTOR

### **Moss Point | Context**



### MOSS POINT

Place or Topic

#### DRAWING TYPE

- Analytical
- Proposal

### TIMING

- Immediate
- Medium Term
- Long Term

### URBAN SCALE

- Street, Blocks, Building
- Neighborhood, District, Corridor

#### IMPLEMENTATION THROUGH

- DesignPolicy
- \_\_ Management

### Regional Analysis

11.17.05

Steven Schukraft

steve.schukraft@hok.com



### Moss Point | Context


### **City History**

**Settlement on the River, Hub of the Regional Timber Industry** 





### Moss Point | Context



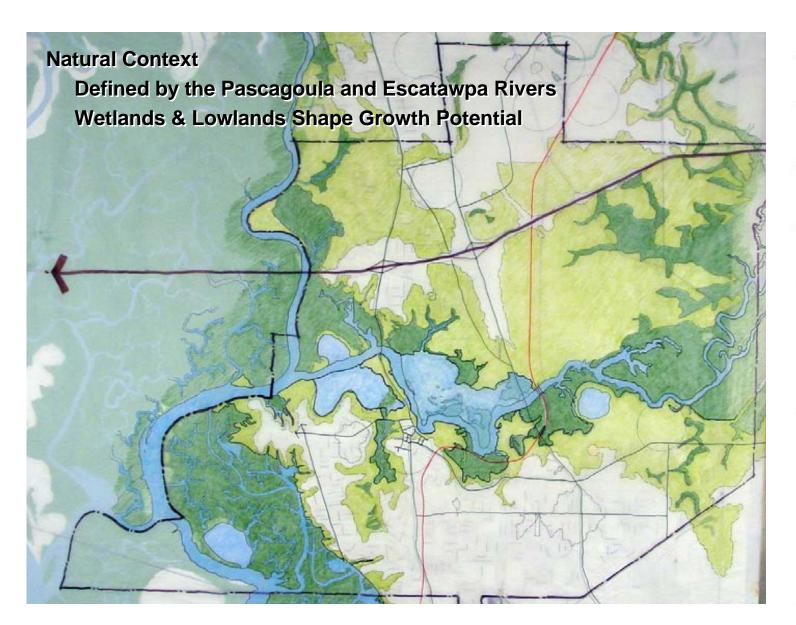
### **Local Economy**

Transitioning from a resource-based economy to services, technology, and tourism.



# ISSISSIPPI RENEWAL FORUM GOVERNOR'S COMMISSION RECEIVES THE SECRETARY SECRE

### **Moss Point | Context**



### MOSS POINT

Place or Tool

#### DRAWING TYPE

 Analytical Proposal

#### \_ 110000

#### TIMING

- \_\_ Immediate
- \_\_ Medium Term \_ Long Term

### URBAN SCALE

- Street, Blocks, Building
- Neighborhood, District, Corridor
- Region

#### IMPLEMENTATION THROUGH

- DesignPolicy
- \_\_ Management

### Preserves & Reserves

Drawing Title

11.17.05

Date

### Steven Schukraft

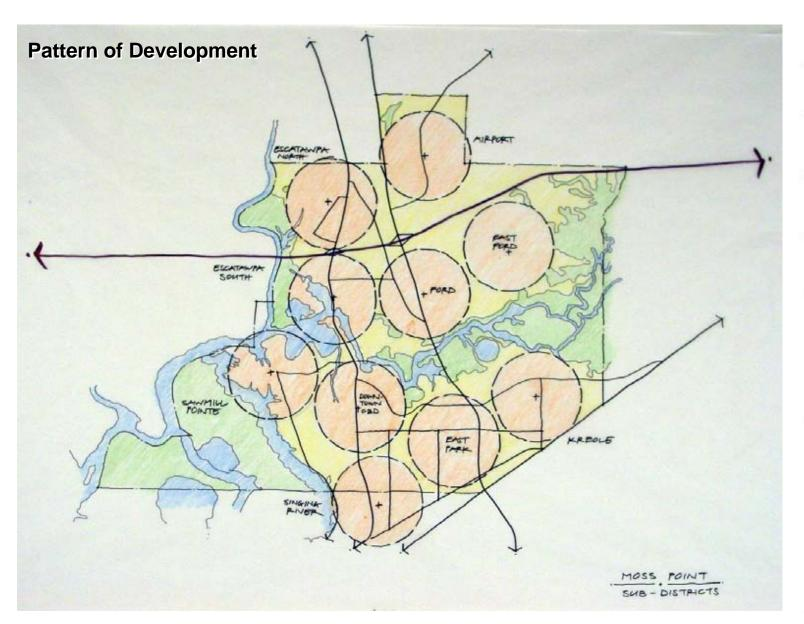
uma of Contact for Additional Information

### steve.schukraft@hok.com

E-mail address

# GOVERNOR'S COMMISSION EXCEVERY, RESULTING RESERVAL CNU See transmi

### Moss Point | Context



### MOSS POINT

Place or Topic

### DRAWING TYPE

- Analytical Proposal

### TIMING

- Immediate
- Medium Term Long Term

### URBAN SCALE

- Street, Blocks, Building
- Neighborhood, District, Corridor
- Region

#### IMPLEMENTATION THROUGH

- Design
- Policy
- \_\_ Management

### Existing Districts Drawing Title

11.17.05

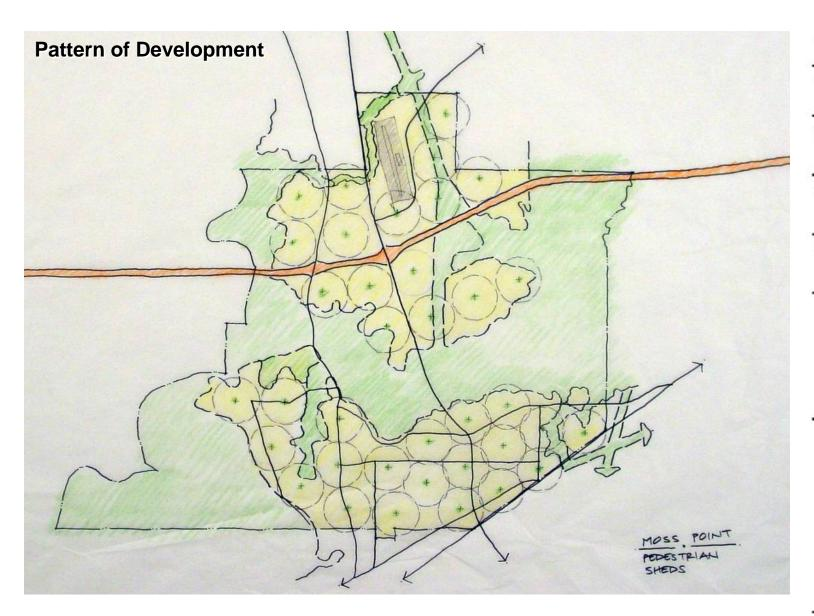
Steven Schukraft

Name of Contact for Additional Information

steve.schukraft@hok.com

# GOVERNOR'S COMMISSION EXCEPTAL SERVICE

### Moss Point | Context



### MOSS POINT

Place or Topic

### DRAWING TYPE

- Analytical Proposal

### TIMING

- Immediate Medium Term
- Long Term

### URBAN SCALE

- Street, Blocks, Building
  Neighborhood, District, Corridor
  Region

#### IMPLEMENTATION THROUGH

- Design Policy
- \_\_ Management

### Preliminary Nhd Analysis

Drawing Title

11.17.05

### Steven Schukraft

Name of Contact for Additional Information

### steve.schukraft@hok.com

E-mail address



### Moss Point | Context





### **Moss Point | Vision**





# **Emerging Vision**

A Close Knit Community
Connected to the River
Sustainable Neighborhoods
Diverse Housing
Clean Industry
Creative Spirit







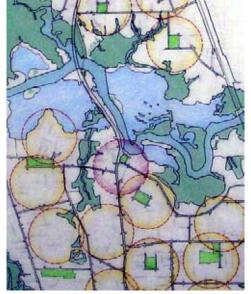
Reinforce & Improve Neighborhoods City-wide

Regenerate the Kreole Neighborhood

Guide Growth & Limit Sprawl in Escatawpa

Reestablish Downtown as the Heart of the City

Strengthen Regional Connections







### **Livable Neighborhoods City-Wide**



### MOSS POINT

Place or Topic

### DRAWING TYPE

Analytical Proposal

### TIMING

- Immediate Medium Term
- Long Term

- URBAN SCALE
  Street, Blocks, Building
  Neighborhood, District, Corridor
  - Region

### IMPLEMENTATION THROUGH

- Design Policy
- \_\_ Management

### Neighborhood Structure

11.17.05

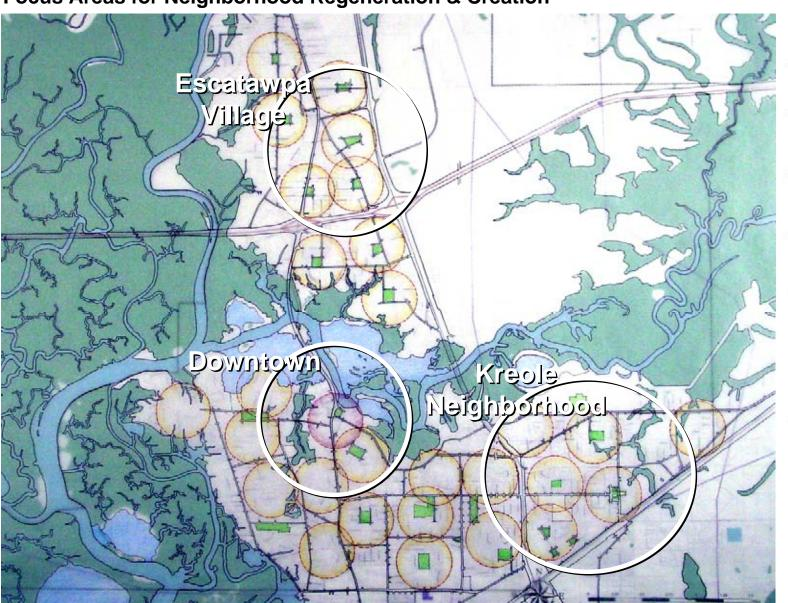
### Steven Schukraft

Name of Contact for Additional Information

### steve.schukraft@hok.com



### Focus Areas for Neighborhood Regeneration & Creation



### MOSS POINT

Place or Topi

#### DRAWING TYPE

Analytical Proposal

### TIMING

- \_\_ Immediate
- Medium Term Long Term

### URBAN SCALE

- Street, Blocks, Building
- Neighborhood, District, Corridor
- Region

#### IMPLEMENTATION THROUGH

- Design Policy
- \_\_ Management

### Neighborhood Structure

Drawing Title

11.17.05

late.

### Steven Schukraft

Name of Contact for Additional Information

### steve.schukraft@hok.com

E-mail address



# **Proposals: Kreole Village Center**



### Vision

Strengthen identity, ensure stability, and celebrate the history of the Kreole community

### **Elements**

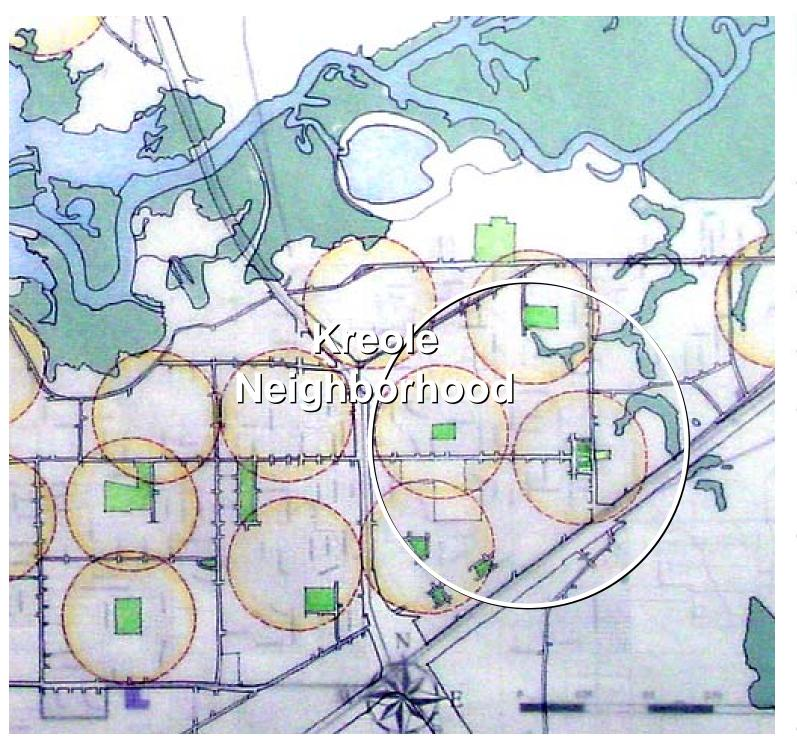
New public square and civic building as anchors.

Expanded housing—age-in-place and first time buyers.

Options to move out floodplain but stay in neighborhood.

Preservation and celebration of neighborhood history.

New park and trail system in floodplains





### MOSS POINT

Place or Topic

### DRAWING TYPE

- Analytical Proposal

### TIMING

- \_\_ Immediate \_\_ Medium Term \_\_ Long Term

- URBAN SCALE
  Street, Blocks, Building
  Neighborhood, District, Corridor
- Region

### IMPLEMENTATION THROUGH

- Design Policy
- \_\_ Management

### Neighborhood Location Drawing Title

11.17.05

Steven Schukraft

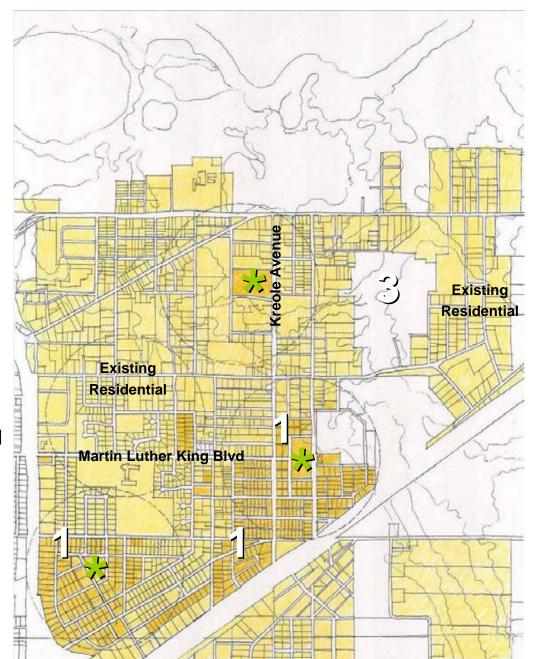
Name of Contact for Additional Information

steve.schukraft@hok.com

E-mail address

### Neighborhood Restructuring

- Neighborhoods designed around public parks and squares.
- ? Site for new civic building.
- Floodplain preservation and natural trails.
- New Neighborhood Parks & Squares





### MOSS POINT

#### DRAWING TYPE

Analytical Proposal

#### TIMING

- Immediate
- Medium Term
- Long Term

### URBAN SCALE

- Street, Blocks, Building
- Neighborhood, District, Corridor
- Region

#### IMPLEMENTATION THROUGH

- Design
- Policy
- Management

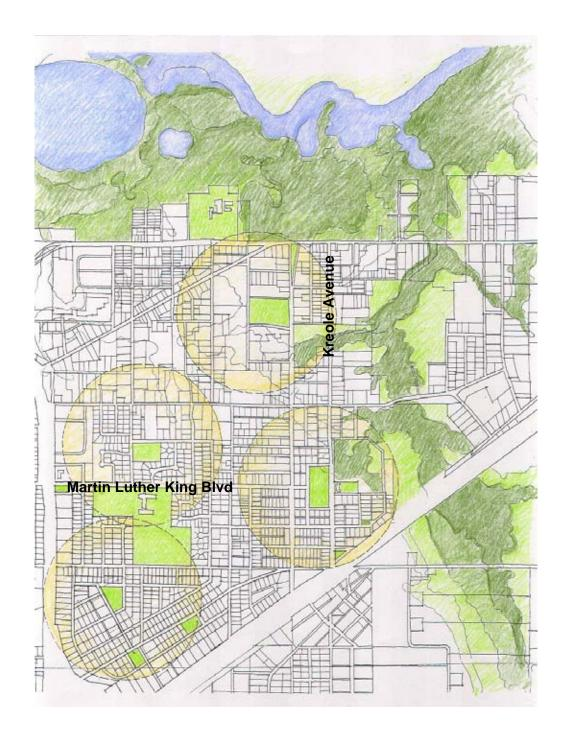
### Neighborhood Restructuring

11.17.05

### Steven Schukraft

### steve.schukraft@hok.com

### Parks, Squares & **Preserves**





### MOSS POINT

Place or Topic

#### DRAWING TYPE

Analytical Proposal

### TIMING

- Immediate
- Medium Term
- Long Term

### URBAN SCALE

- Street, Blocks, Building
  Neighborhood, District, Corridor
  Region

#### IMPLEMENTATION THROUGH

- \_ Design \_ Policy
- \_\_ Management

### Parks, Squares, & Preserves

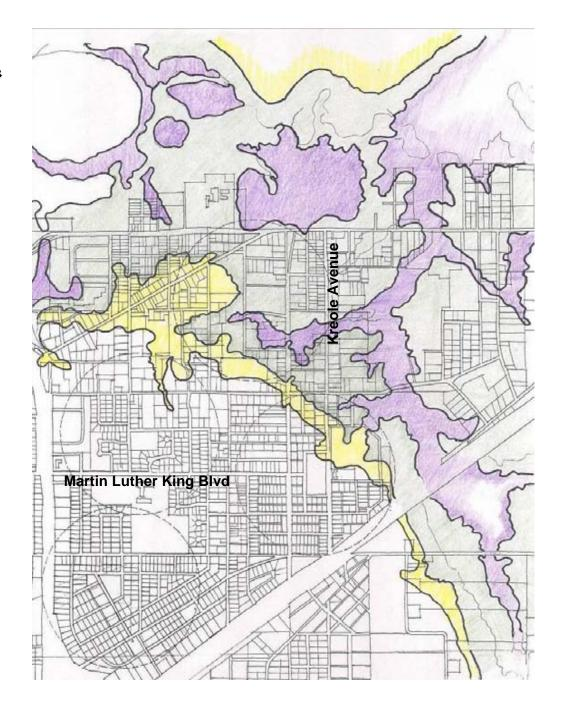
11.17.05

### Steven Schukraft

Name of Contact for Additional Information

### steve.schukraft@hok.com

### **Advisory Flood & Velocity Zones**





### MOSS POINT

| ino |  |  |  |
|-----|--|--|--|
|     |  |  |  |

### DRAWING TYPE

- Analytical Proposal

### TIMING

- Immediate Medium Term
- Long Term

### URBAN SCALE

- Street, Blocks, Building
  Neighborhood, District, Corridor
- Region

#### IMPLEMENTATION THROUGH

- Design Policy
- \_\_ Management

### Advisory Flood & V Zones

11.17.05

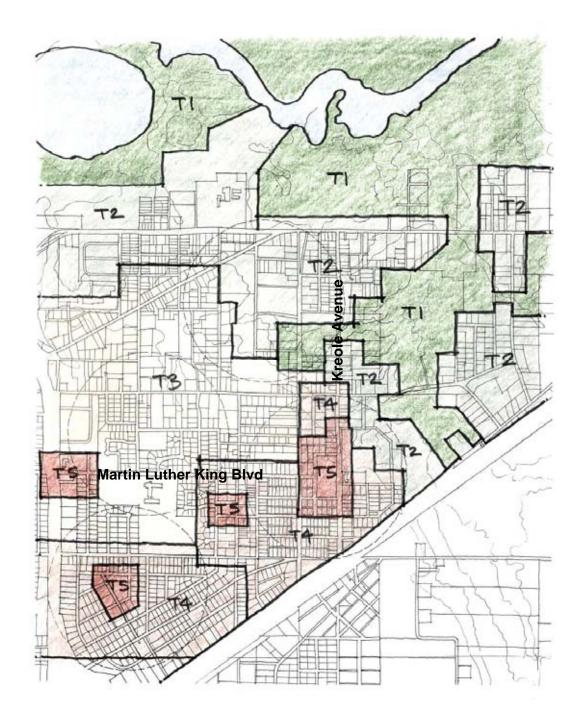
### Steven Schukraft

Name of Contact for Additional Information

### steve.schukraft@hok.com

E-mail address

### **Regulating Plan**





### MOSS POINT

Place or Topic

### DRAWING TYPE

Analytical Proposal

### TIMING

- Immediate Medium Term
- \_ Long Term

- URBAN SCALE
  Street, Blocks, Building
  Neighborhood, District, Corridor
  - Region

### IMPLEMENTATION THROUGH

- Design Policy
- \_\_ Management

### Regulating Plan

Drawing Title

11.17.05

### Steven Schukraft

Name of Contact for Additional Information

### steve.schukraft@hok.com

E-mail address



# **Proposals: Escatawpa Village**



### Vision

A clear guide for neighborhood development in the Escatawpa community.

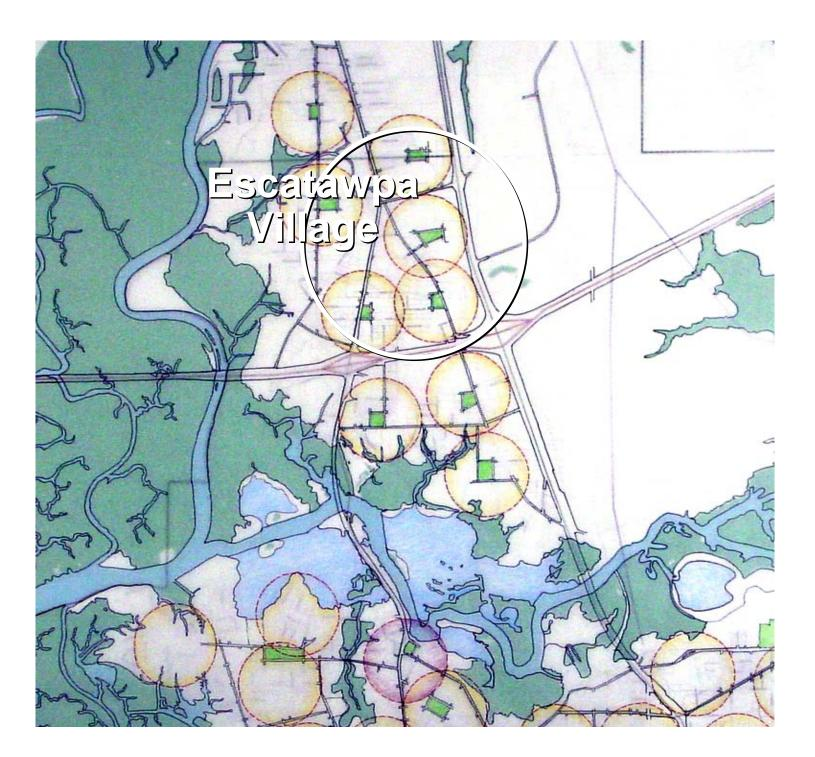
### **Elements**

Parks and squares as centers of walkable neighborhoods.

Sprawl contained and redirected to new village center.

District reserved for tech/industrial development.

School site integrated in new community.





### MOSS POINT

Place or Topic

### DRAWING TYPE

- Analytical Proposal

### TIMING

- \_\_ Immediate \_\_ Medium Term \_\_ Long Term

- URBAN SCALE
  Street, Blocks, Building
  Neighborhood, District, Corridor
  - Region

### IMPLEMENTATION THROUGH

- Design
  Policy
  Management

### Neighborhood Location

Drawing Title

11.17.05

Date

### Steven Schukraft

Name of Contact for Additional Information

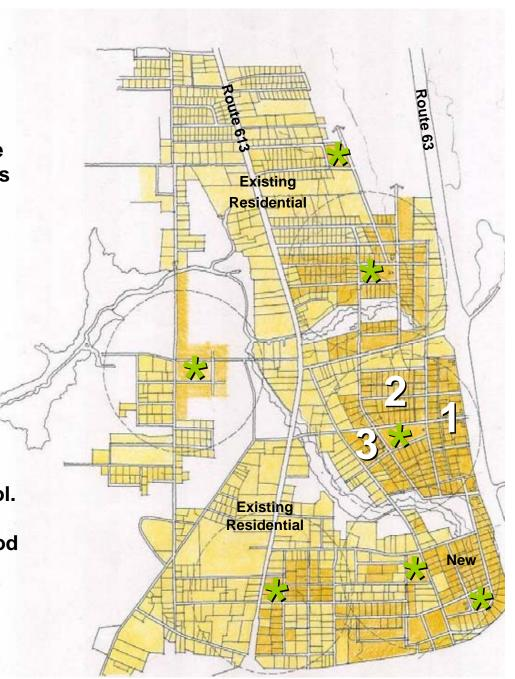
### steve.schukraft@hok.com

E-mail address

### Neighborhood Restructuring

- Mixed Use Village on Route 63 offers an alternative to sprawling development.
- Site for FEMA
   Community following Traditional Neighborhood Design principles.
- Site for new elementary school.

New Neighborhood Parks & Squares





### MOSS POINT

#### DRAWING TYPE

Analytical - Proposal

- Immediate
- Medium Term
- Long Term

### URBAN SCALE

- Street, Blocks, Building
- Neighborhood, District, Corridor

#### IMPLEMENTATION THROUGH

- Design
- Policy
- Management

### Neighborhood Restructuring

11.17.05

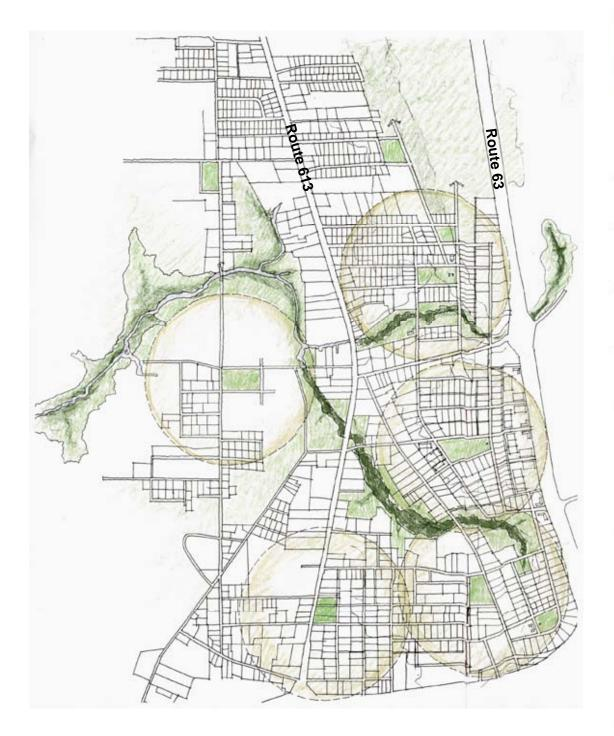
Steven Schukraft

Name of Contact for Additional Informatio

steve.schukraft@hok.com

E-mail address

### Parks, Squares & **Preserves**





### MOSS POINT

Place or Topic

### DRAWING TYPE

Analytical Proposal

### TIMING

Immediate Medium Term

Long Term

URBAN SCALE
Street, Blocks, Building
Neighborhood, District, Corridor
Region

#### IMPLEMENTATION THROUGH

\_\_ Design \_\_ Policy

\_\_ Management

### Parks, Squares & Preserves

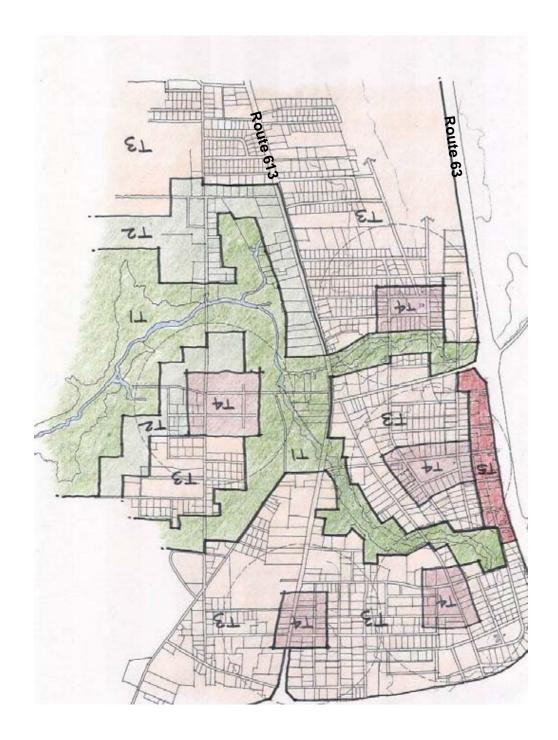
11.17.05

Steven Schukraft

Name of Contact for Additional Information

steve.schukraft@hok.com

### **Regulating Plan**





### MOSS POINT

Place or Topic

### DRAWING TYPE

Analytical Proposal

### TIMING

- Immediate Medium Term Long Term

- URBAN SCALE
  Street, Blocks, Building
  Neighborhood, District, Corridor
  Region

### IMPLEMENTATION THROUGH

- Design
  Policy
  Management

### Regulating Plan

11.17.05

### Steven Schukraft

Name of Contact for Additional Information


### steve.schukraft@hok.com

E-mail address



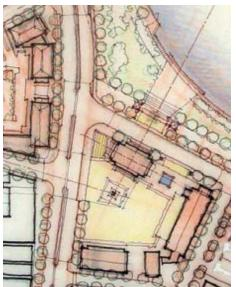


# **Proposals: Downtown**





Reestablish Downtown Moss Point as a lively, beautiful and walkable place, with shops, restaurants, housing, new civic buildings and public spaces.



### **Elements**

Narrowed and realigned Main Street.

City Hall relocated from the floodplain.

Expanded riverfront park and new public square.

A mix of civic buildings, housing, shops and cafes.

New education, event, and exhibit facility on the water.





### MOSS POINT

Place or Topic

### DRAWING TYPE

- Analytical Proposal

### TIMING

- \_\_ Immediate \_\_ Medium Term \_\_ Long Term

- URBAN SCALE
  Street, Blocks, Building
  Neighborhood, District, Corridor
  - Region

### IMPLEMENTATION THROUGH

- \_ Design \_ Policy
- \_\_ Management

### Downtown Location

11.17.05 Date

Steven Schukraft

steve.schukraft@hok.com E-mail address





























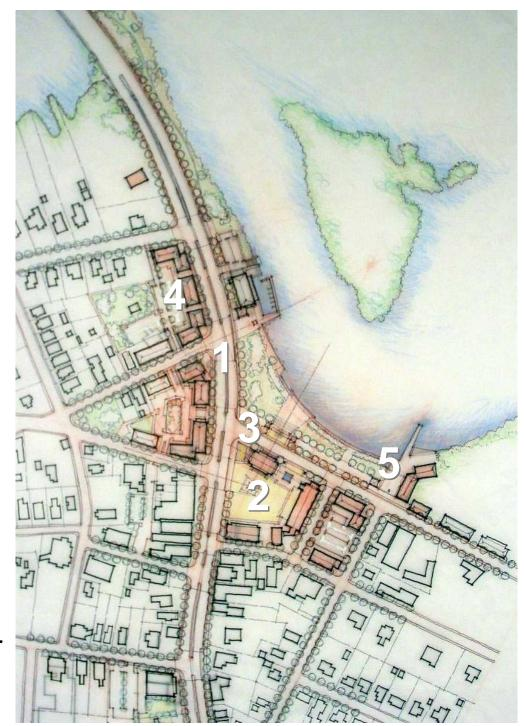






### **Illustrative Plan** Alternative A

- **Narrowed Main** Street with median reservation for street car.
- Realignment of **Denny to capture** space for river front park
- ✓ New housing and shops overlooking the river.
- Improved Park with Interpretive/ **Educational Center** and Kayak Launch





### MOSS POINT

#### DRAWING TYPE

Analytical Proposal

- Medium Term
- Long Term

### URBAN SCALE

- Street, Blocks, Building
- Neighborhood, District, Corridor

#### IMPLEMENTATION THROUGH

- Design
- Management

### Town Center Plan A

11.17.05

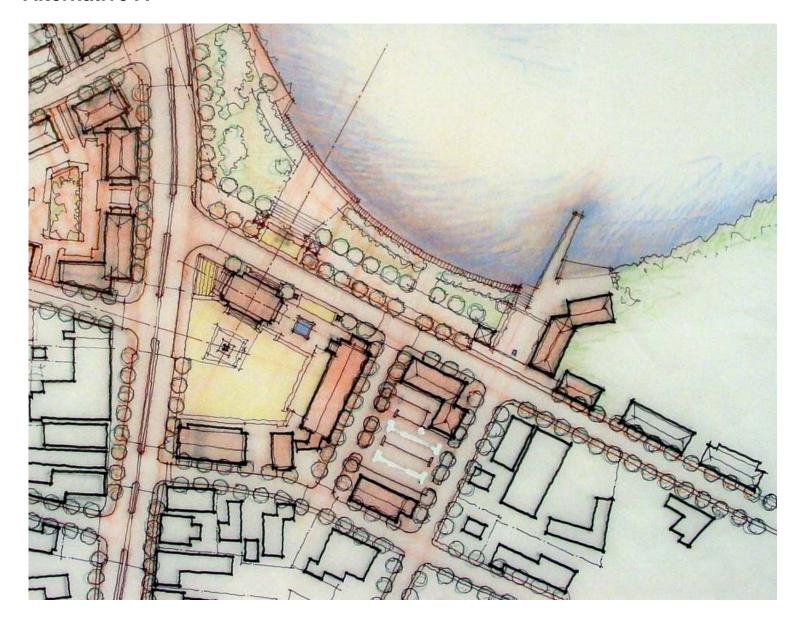
Steven Schukraft

Name of Contact for Additional Informatio

steve.schukraft@hok.com

E-mail address

## **Illustrative Plan Alternative A**





### MOSS POINT

|  |  | Too |  |
|--|--|-----|--|
|  |  |     |  |

#### DRAWING TYPE

- Analytical Proposal

#### TIMING

- Immediate Medium Term
- \_\_ Long Term

- URBAN SCALE
  Street, Blocks, Building
  Neighborhood, District, Corridor
  Region

#### IMPLEMENTATION THROUGH

- Design
  Policy
  Management

## Town Center Plan Detail A

11.17.05

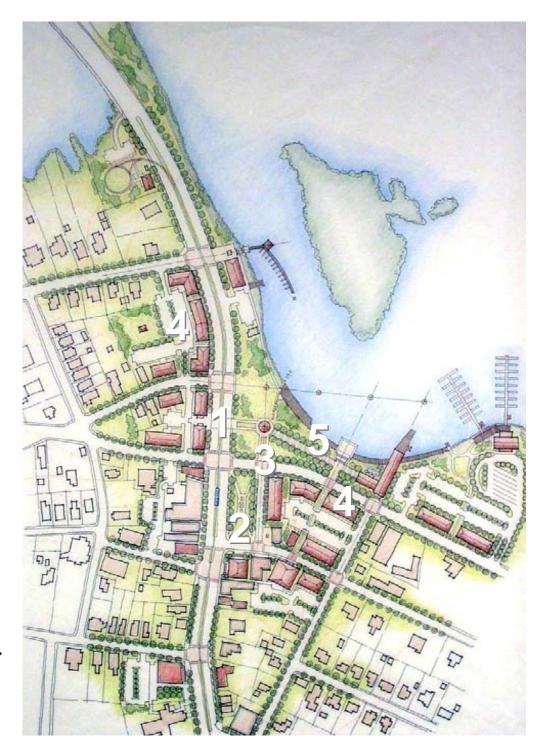
#### Steven Schukraft

Name of Contact for Additional Information

### steve.schukraft@hok.com

# Illustrative Plan Alternative B

- Narrowed Main
  Street with median reservation for street car.
- Realignment of Denny to capture space for river front park
- New housing and shops overlooking the river.
- Improved Park with Interpretive/
  Educational Center and Kayak Launch





#### MOSS POINT

Place or Topic

#### DRAWING TYPE

Analytical Proposal

#### TIMINO

- \_ Immediate
- Medium Term
  Long Term

#### URBAN SCALE

- Street, Blocks, Building
- Neighborhood, District, Corridor
- \_\_ Region

#### IMPLEMENTATION THROUGH

- Design
- Management

#### Town Center Plan B

Drawing Titl

11.17.05

Steven Schukraft

steve.schukraft@hok.com

## **Illustrative Plan Alternative B**





### MOSS POINT

Place or Topic

#### DRAWING TYPE

Analytical Proposal

#### TIMING

- Immediate
- Medium Term Long Term

- URBAN SCALE
  Street, Blocks, Building
  Neighborhood, District, Corridor
  Region

#### IMPLEMENTATION THROUGH

- Design Policy
- \_\_ Management

### Town Center Plan Detail A

Drawing Title

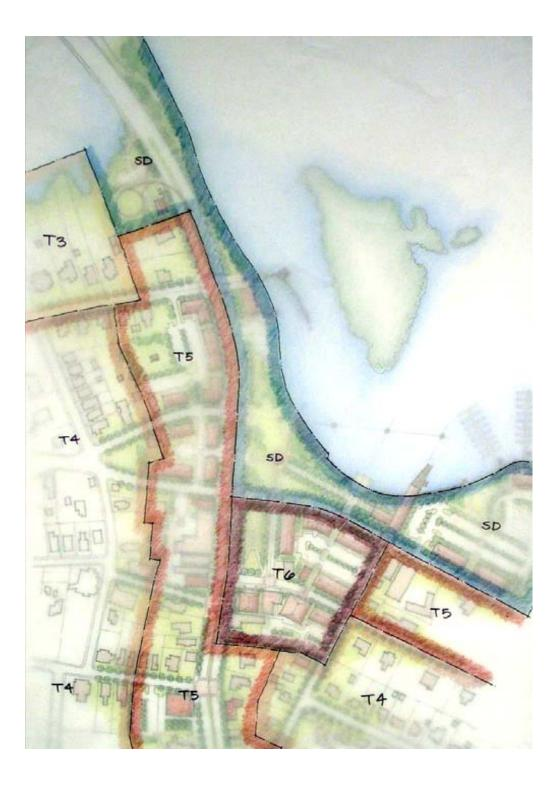
11.17.05

#### Steven Schukraft

Name of Contact for Additional Information

#### steve.schukraft@hok.com

## **Regulating Plan**





### MOSS POINT

Place or Topic

#### DRAWING TYPE

Analytical Proposal

#### TIMING

- \_\_ Immediate \_\_ Medium Term \_\_ Long Term

- URBAN SCALE

  Street, Blocks, Building

  Neighborhood, District, Corridor
  Region

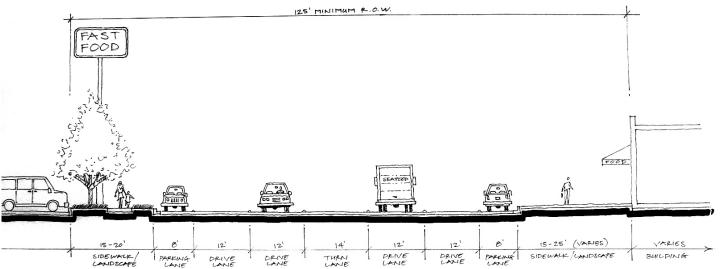
# IMPLEMENTATION THROUGH Design Policy Management

## Town Center B Regulating Drawing Title


11.17.05 Date

Steven Schukraft

steve.schukraft@hok.com E-mail address



MOSS POINT EXISTING MA STREET SEC



**Main Street Existing & Proposed Street Sections** 



#### MOSS POINT

Place or Topic

#### DRAWING TYPE

Analytical Proposal

#### TIMING

- Immediate Medium Term
- \_ Long Term

#### URBAN SCALE

- Street, Blocks, Building
- Neighborhood, District, Corridor
- Region

#### IMPLEMENTATION THROUGH

- Design
- Policy
- \_\_ Management

#### Main Street Sections

. . . . . . . . . . .

11.17.05


Steven Schukraft

Name of Contact for Additional Information

steve.schukraft@hok.com

E-mail address

## **New City Hall**





### MOSS POINT

Place or Topic

#### DRAWING TYPE

Analytical Proposal

#### TIMING

- Immediate Medium Term
- Long Term

- URBAN SCALE
  Street, Blocks, Building
  Neighborhood, District, Corridor
  Region

# IMPLEMENTATION THROUGH Design Policy

- \_\_ Management

## Design Study for City Hall

11.17.05


#### Steven Schukraft

Name of Contact for Additional Information

### steve.schukraft@hok.com

E-mail address

### **New Police Station**





### MOSS POINT

|  | ace |  |  |
|--|-----|--|--|
|  |     |  |  |

#### DRAWING TYPE

Analytical Proposal

#### TIMING

- Immediate Medium Term
- Long Term

- URBAN SCALE
  Street, Blocks, Building
  Neighborhood, District, Corridor
  Region

#### IMPLEMENTATION THROUGH

- \_\_ Design \_\_ Policy
- \_\_ Management

## Design Study for Police Station Drawing Title

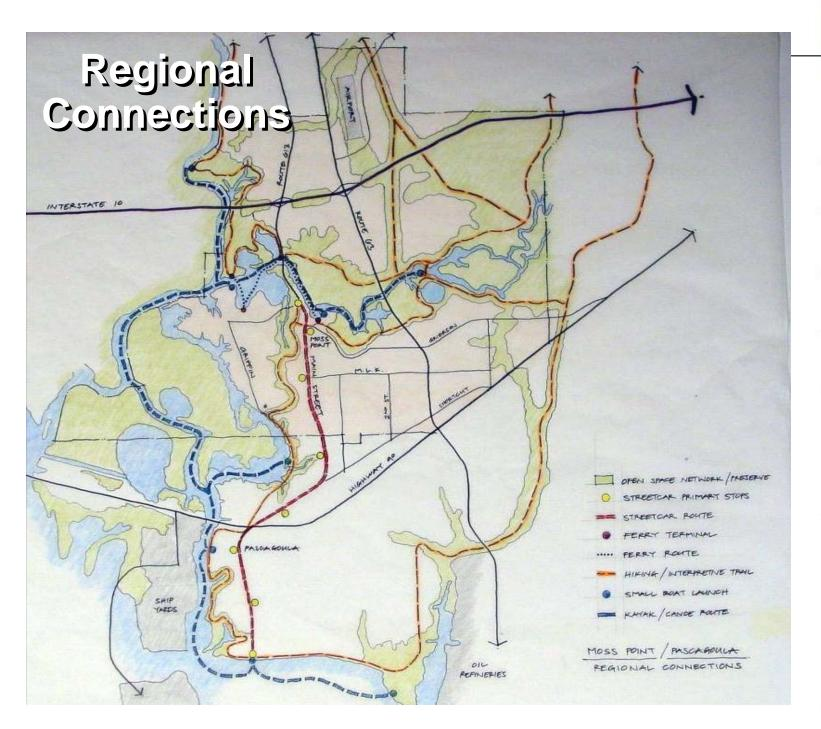
11.17.05 Date

#### Steven Schukraft

Name of Contact for Additional Information

#### steve.schukraft@hok.com

E-mail address





#### MOSS POINT

Place or Topic

#### DRAWING TYPE

Analytical Proposal

#### TIMING

- \_\_ Immediate
- \_\_ Medium Term
- \_\_ Long Term

#### URBAN SCALE

- \_\_ Street, Blocks, Building
- Neighborhood, District, Corridor
- Regi

#### IMPLEMENTATION THROUGH

- DesignPolicy
- \_\_ Management

### Regional Linkages

Drawing Title

11.17.05

Date

#### Steven Schukraft

Name of Contact for Additional Information

### steve.schukraft@hok.com

mail address





## **Recommended Strategic Actions**

## **DESIGN**

Require development to take the form of interconnected neighborhoods with central public spaces, mixed housing, and neighborhood services within easy walking distance of residents.

Concentrate commercial development in a new village center along Route 63. The center is designed to include hotels and restaurants, shops, apartments and live/work housing units.

Provide a range of housing types to increase affordability and opportunities for home ownership, aging-in-place (retirement housing), and movement out of areas prone to flooding.





# **Recommended Strategic Actions**

## **POLICY**

Define downtown plan with associated codes encouraging new mixed use, urban development

Adopt policies and codes limiting low density, auto-oriented development along the City's primary travel corridors, including Main Street and 63.

Complete detailed land plan.

### **Moss Point**



## **Recommended Strategic Actions**

## **MANAGEMENT**

Develop a industrial/commercial special district east of the airport on Saracina Road. Reserve land for high-employment generating uses requiring large floor plate buildings, and ready rail and highway access.

Initiate dialogue with residents regarding relocation options and opportunities.

Continue and expand efforts to position Moss Point as a gateway to the region's environmental and cultural resources.

Pursue recognition through state and federal heritage area, outdoor recreation, preservation, and environmental programs and initiatives.



# **Moss Point**

## **Team Contact:**

Steve Schukraft, The HOK Planning Group 3223 Grace Street NW, Washington, DC 20007 steve.schukraft@hok.com 202 339-8700